

## India Meteorological Department (Ministry of Earth Sciences)

#### **BULLETIN NO. 5 (ARB/01/2022)**

TIME OF ISSUE:0830 HOURS IST

DATED: 17.07.2022

FROM: INDIA METEOROLOGICAL DEPARTMENT (FAX NO. 24643965/24699216/24623220)

TO: CONTROL ROOM, NDM, MINISTRY OF HOME AFFAIRS (FAX.NO. 23093750)

**CONTROL ROOM NDMA (FAX.NO. 26701729)** 

**CABINET SECRETARIAT (FAX.NO.23012284, 23018638)** 

PS TO HON'BLE MINISTER FOR S & T AND EARTH SCIENCES (FAX NO.23316745)

SECRETARY, MOES (FAX NO. 24629777)

H.Q. (INTEGRATED DEFENCE STAFF AND CDS) (FAX NO. 23005137/23005147)

**DIRECTOR GENERAL, DOORDARSHAN (23385843)** 

**DIRECTOR GENERAL, AIR (23421105, 23421219)** 

**PIB MOES (FAX NO. 23389042)** 

UNI (FAX NO. 23355841)

D.G. NATIONAL DISASTER RESPONSE FORCE (NDRF) (FAX NO. 26105912, 2436 3260)

**DIRECTOR, PUNCTUALITY, INDIAN RAILWAYS (FAX NO. 23388503)** 

CHIEF SECRETARY, GUJARAT (FAX NO. 079-23250305)

CHIEF SECRETARY, DAMAN & DIU (FAX NO. 0260-2230775)

CHIEF SECRETARY, DADRA & NAGAR HAVELI (FAX NO. 0260-2645466)

CHIEF SECRETARY, MAHARASHTRA (FAX NO. 022- 22028594)

CHIEF SECRETARY, GOA (FAX NO. 0832-2415201)

CHIEF SECRETARY, KARNATAKA (FAX NO. 080-22258913)

CHIEF SECRETARY, KERALA (FAX NO. 0471-2327176)

ADMINISTRATOR, LAKSHADWEEP ISLANDS (FAX NO. 0413-262184)

CHIEF SECRETARY, TAMIL (FAX NO. 044-25672304)

#### Sub: Depression over Northeast Arabian Sea off Saurashtra and Kutch coasts

The depression over Northeast Arabian Sea off Saurashtra and Kutch coasts moved northwestwards slowly during last 6 hours with a speed of 5 kmph and lay centered at 0530 hours IST of 17<sup>th</sup> July, 2022 over the same region near latitude 22.8°N and longitude 68.5°E, about 170 km west-northwest of Porbandar (Gujarat), 70 km west-northwest of Okha (Gujarat), 70 km south-southwest of Naliya (Gujarat) and 270 km south-southeast of Karachi (Pakistan).

It is very likely to move west-northwestwards towards Oman coast across northwest Arabian Sea during next 48 hours.

#### Warnings:

#### (i) Rainfall (warning graphics enclosed)

**17**<sup>th</sup> **July**: Light to moderate rainfall at many places very likely over Saurashtra & Kutch. Thereafter, there will be no adverse impact of this system on rainfall over the state.

#### (ii) Wind warning

17th July: Squally weather with wind speed reaching 45-55 kmph gusting to 65 kmph very likely along & off Gujarat Coasts till evening of today, the 17<sup>th</sup> July. Squally weather with wind speed reaching 45-55 kmph gusting to 65 kmph very likely over northeast and adjoining northwest Arabian Sea. Strong winds with speed reaching 45-55 kmph gusting to 65 kmph very likely over westcentral and adjoining southwest Arabian Sea. Strong winds with speed reaching 40-50 kmph gusting to 60 kmph very likely over eastcentral and adjoining south Arabian Sea.

**18<sup>th</sup> July:** Squally weather with wind speed reaching 40-50 kmph gusting to 70 kmph very likely over northwest Arabian Sea. Strong winds with speed reaching 45-55 kmph gusting to 65 kmph very likely over westcentral Arabian Sea.

#### (iii) Sea condition

17<sup>th</sup> July: Sea condition is very likely to become rough to very rough along & off Gujarat coast till evening of today, the 17<sup>th</sup> July; over northeast and adjoining northwest Arabian Sea and over central & adjoining south Arabian Sea.

**18**<sup>th</sup> **July:** Sea condition is very likely to become rough to very rough over northwest Arabian Sea and over westcentral Arabian Sea.

#### (iv) Fishermen Warning

17<sup>th</sup> July: Fishermen are advised not to venture along & off Gujarat coast till evening of today, the 17<sup>th</sup> July; into northeast Arabian Sea and central & adjoining south Arabian Sea.

**18**<sup>th</sup> **July:** Fishermen are advised not to venture into northwest Arabian Sea and westcentral Arabian Sea.

The system is under continuous surveillance and the next message will be issued at 1130 hours IST of 17<sup>th</sup> July, 2022.

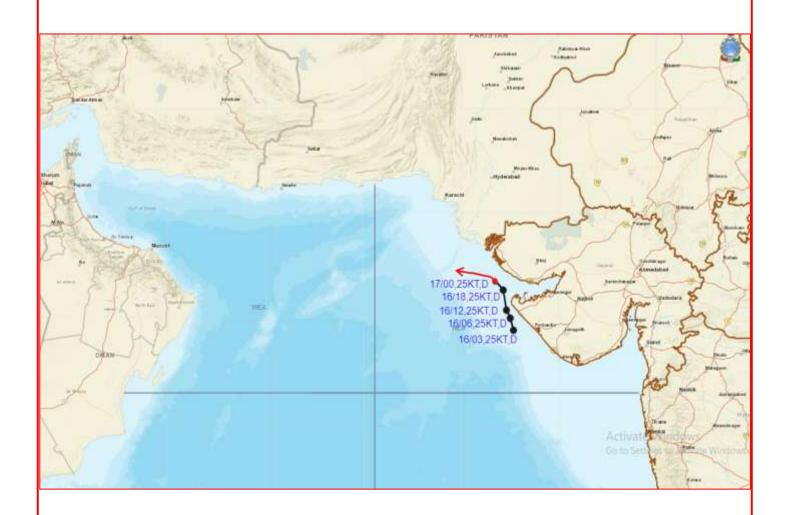
(R.K. Jenamani) Scientist F, RSMC, New Delhi

Copy to: ACWC Mumbai/ ACWC Chennai/ CWC Ahmedabad/CWCThiruvananthapuram/Mc Goa/MC Bengalurur

*LEGEND*: **Heavy Rainfall**: 64.5 to 115.5mm, **Very Heavy Rainfall**: 115.6 to 204.4mm **Most Places**: more than 76% of total stations, **Isolated Places**: Less than 25% of total



### OBSERVED AND FORECAST TRACK OF DEPRESSION OVER NORTHEAST ARABIAN SEA OFF SAURASHTRA AND KUTCH COAST BASED ON 0000 UTC OF 17<sup>th</sup> JULY 2022



DATE/TIME IN UTC IST=UTC + 0530

L: LOW PRESSURE AREA

WML: WELL MARKED LOW PRESSURE AREA

D: DEPRESSION (17-27 KT)

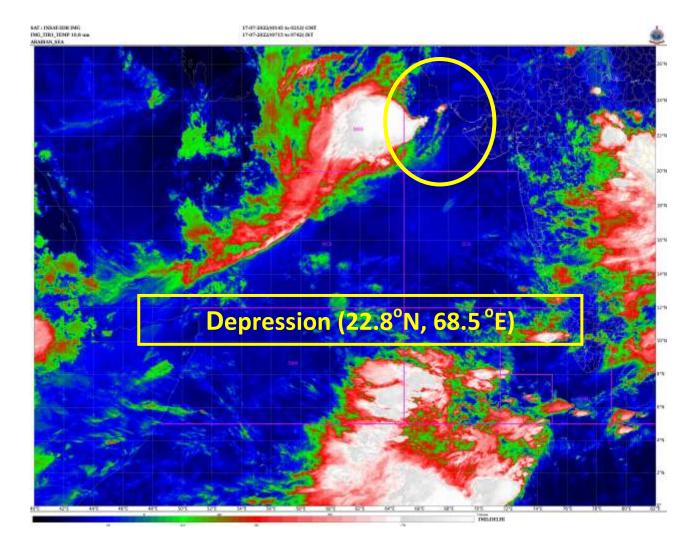
DD: DEEP DEPRESSION (28-33 KT) CS: CYCLONIC STORM (34-47 KT) SCS: SEVERE CYCLONIC STORM (48-63KT)

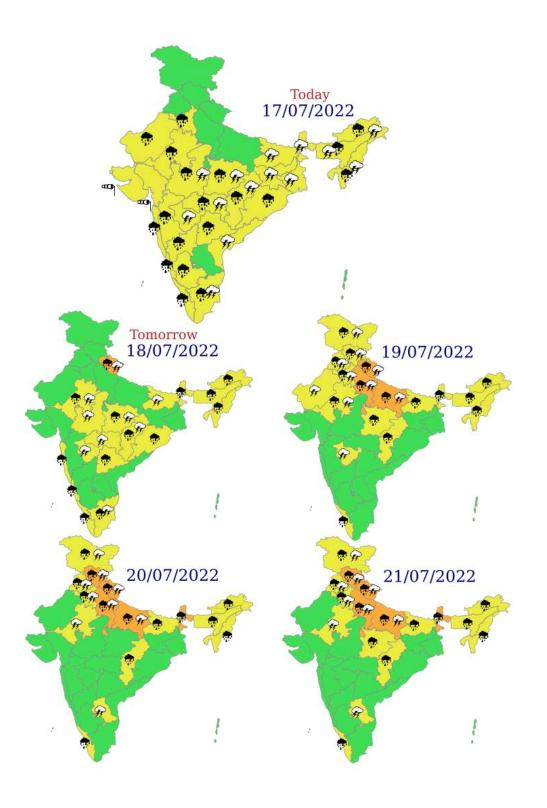
VSCS: VERY SEVERE CYCLONIC STORM (64-89 KT)

ESCS: EXTREMELY SEVERE CYCLONIC STORM (90-119 KT)


Sucs: SUPER CYCLONIC STORM (≥ 120 KT)











Strong Winds









# INDIA METEOROLOGICAL DEPARTMENT FISHERMAN WARNING FOR BAY OF BENGAL AND ARABIAN SEA

